

# WWTP Upgrade and Expansion Project Proposed Temporary Staging Areas

Parks and Recreation Commission June 6, 2018

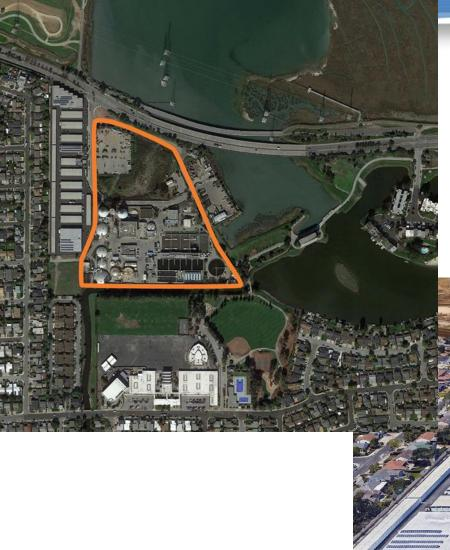


### Agenda

- Wastewater Treatment Plant (WWTP) Project Overview
- Proposed Temporary Staging Areas
- Proposed Alternative Routes and Parking
- Temporary Use Schedule
- Informational Signage
- Recommendation



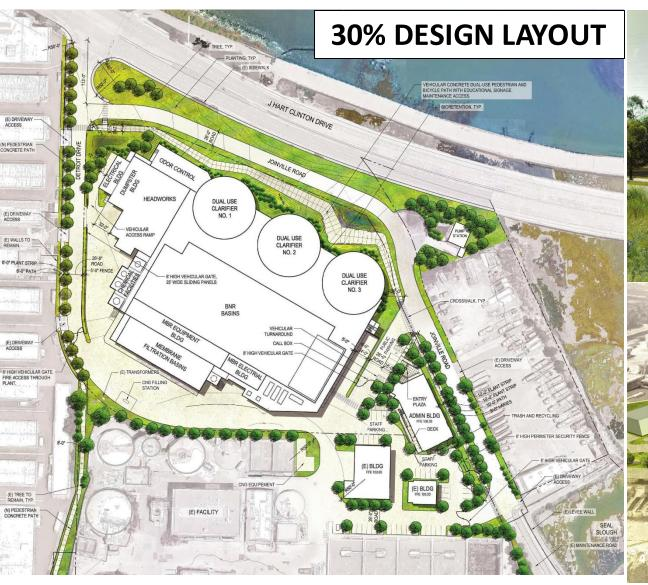




# **WWTP Site Location**

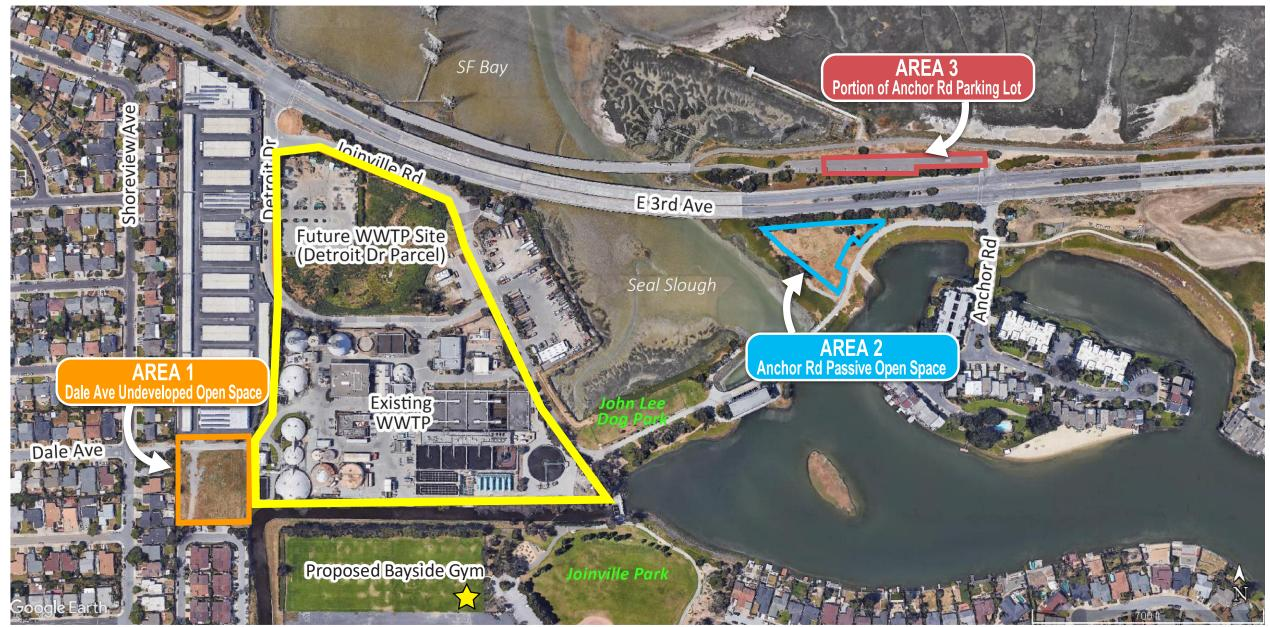


# **WWTP Upgrade & Expansion Conceptual Renderings**





# **Overview of Three Proposed Temporary Staging Areas**





### Area 1: Dale Ave Undeveloped Open Space Proposed Temporary Uses

#### Temporary Uses:

- —Construction trailers/field offices
- -Construction management parking (~40 spaces)
- —Some equipment laydown, if needed

#### Preparation for Use:

- —Grade site to level
- —Parking lot to be covered with decomposed granite
- —Install safety/security lights & screening/fencing
- -Close ped/bike path; provide alternative route(s)

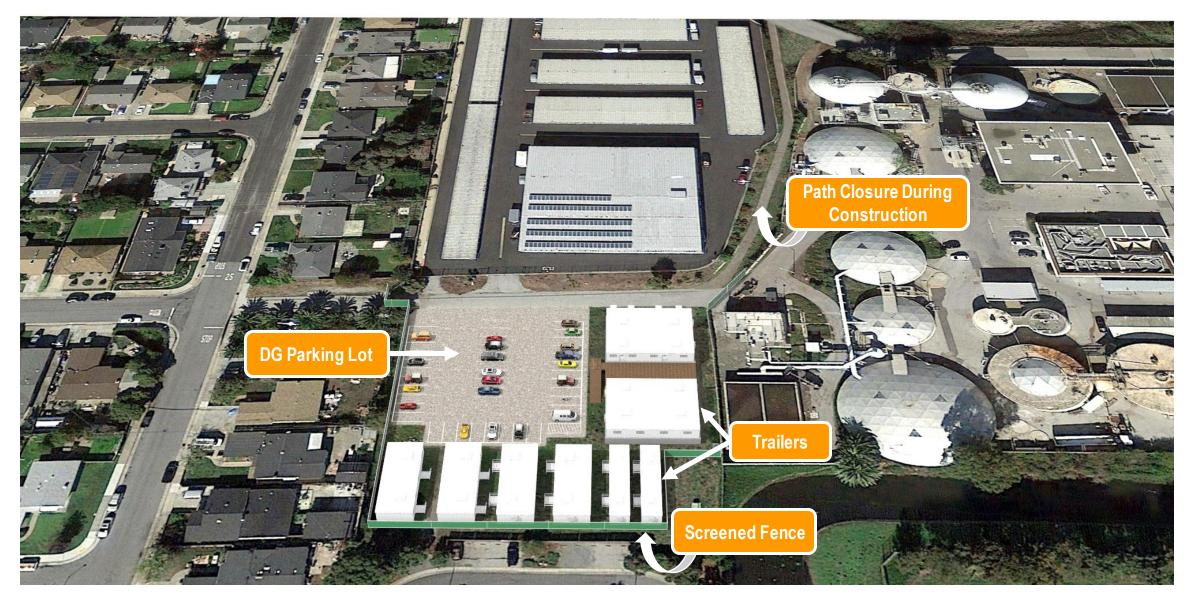
### Access to/from Staging Area:

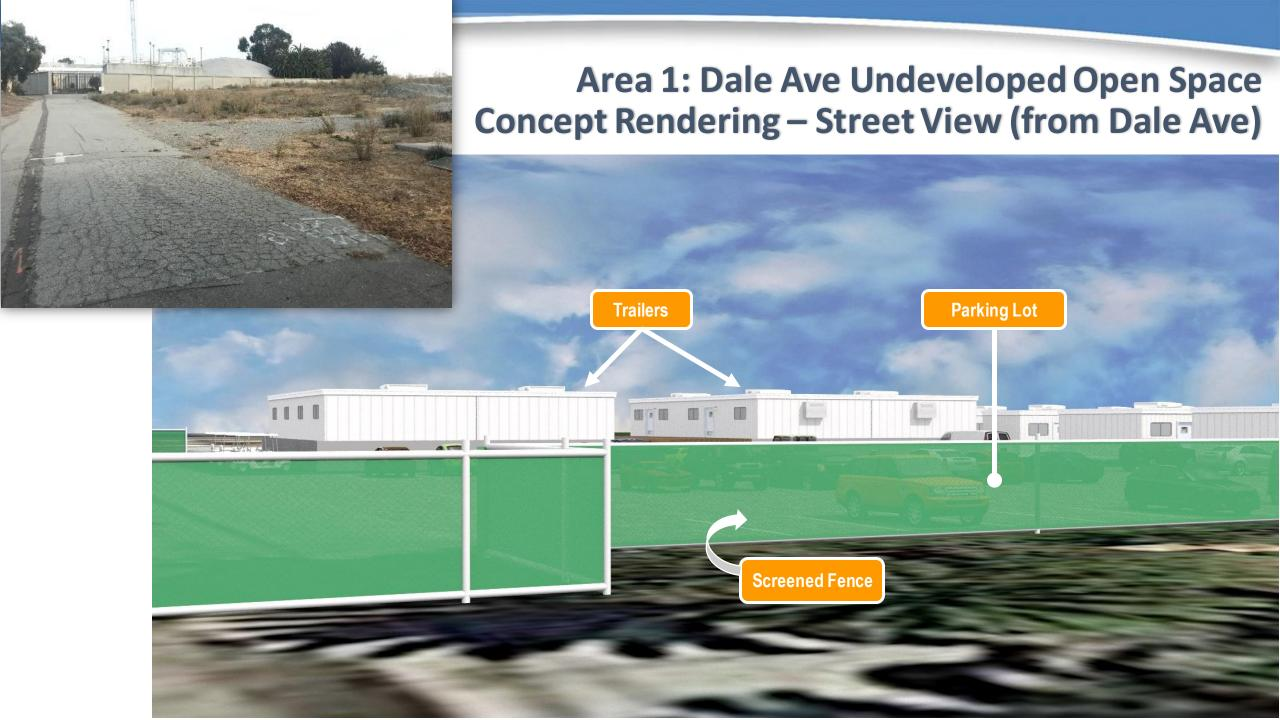
- —From East: Through existing WWTP
- —From West: Emergency access from Dale Ave and Shoreview Ave, and potential access to mobilize construction trailers



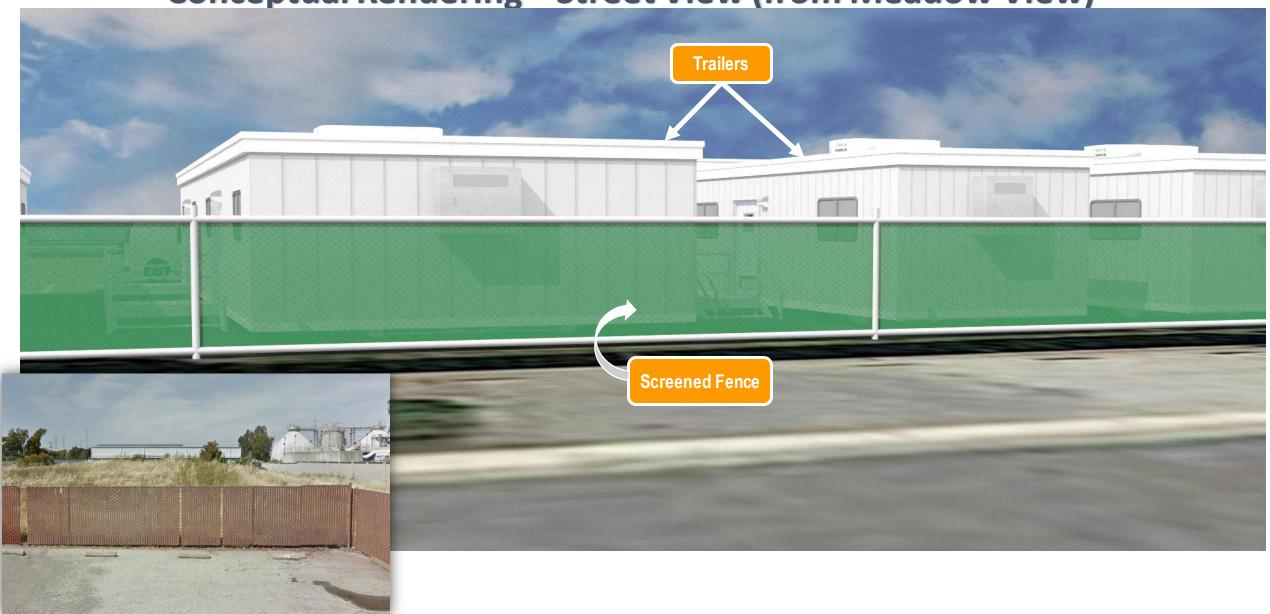
**Typical Construction Trailer** 

### Area 1: Dale Ave Undeveloped Open Space Conceptual Rendering – Aerial View



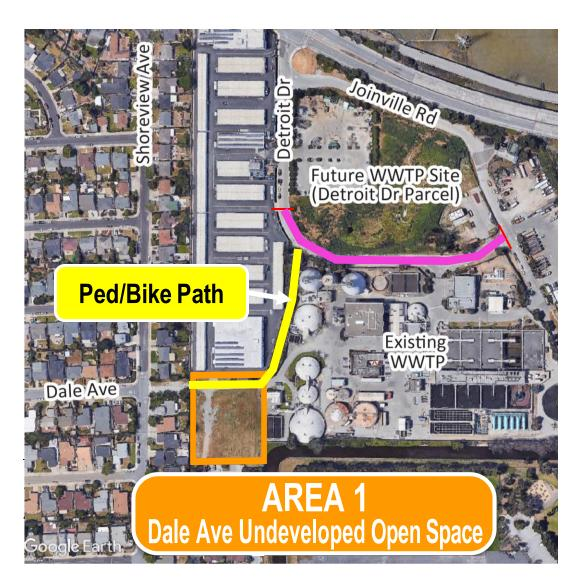


Area 1: Dale Ave Undeveloped Open Space Conceptual Rendering – Street View (from Meadow View)



### Area 1: Dale Ave Undeveloped Open Space Post Construction Restoration

- Restoration Identified:
  - —Remove lighting and screening/fencing
  - -Leave decomposed granite (DG) over parking lot
  - -Restore pedestrian/bike path
- Anticipated Temporary Use Schedule:
  - —October 2018 to December 2023



### **Area 2: Anchor Road Passive Open Space**







### Area 2: Anchor Road Passive Open Space Proposed Temporary Uses

#### Temporary Uses:


- —Contractor parking (~106 parking spots)
- -Equipment laydown, if needed

#### Preparation for Use:

- —Lightly grade site
- -Clearing, grubbing, & tree removal (interior to area only)
- —Place DG surface
- —Install safety/security screening/fencing (path side only)
- -Maintain & accommodate ped, bike, & boat ramp uses

#### Access to/from Staging Area:

- —From East: From 3<sup>rd</sup> Ave to Anchor Rd
- —Potentially from West (For Workers Only, Not Vehicles/ Materials): Path from Detroit Dr, along the front of dog park, and across bridge over Seal Slough

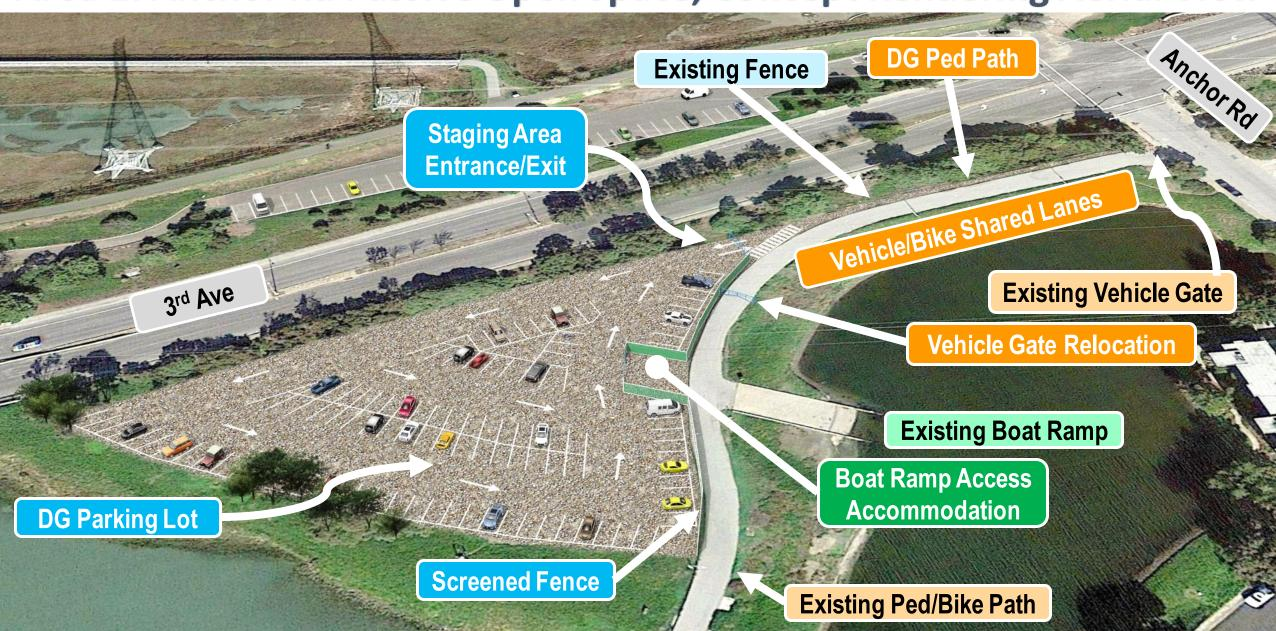


**Decomposed Granite Parking Example** 



Chain Link Fence w/ Screening

### Area 2: Anchor Rd Passive Open Space, Concept Rendering Aerial View



# Area 2: Anchor Road Passive Open Space Vehicle, Pedestrian, and Bicycle Accommodations



# **Area 2: Anchor Road Passive Open Space Post Construction Restoration**

- Restoration Identified:
  - —Leave DG surface
  - —Remove screened fencing
  - -Restore vehicle gate to original location
- Anticipated Temporary Use Schedule:
  - —September 2019 to August 2022







### **Area 3: Portion of Anchor Road Parking Lot**









### Area 3: Portion of Anchor Road Parking Lot Proposed Temporary Uses

### Temporary Uses:

- Designate contractor parking (~37 parking spots)
- -Reserve 8 public parking spaces, including 1 ADA (located closest to Bay Trail access path)

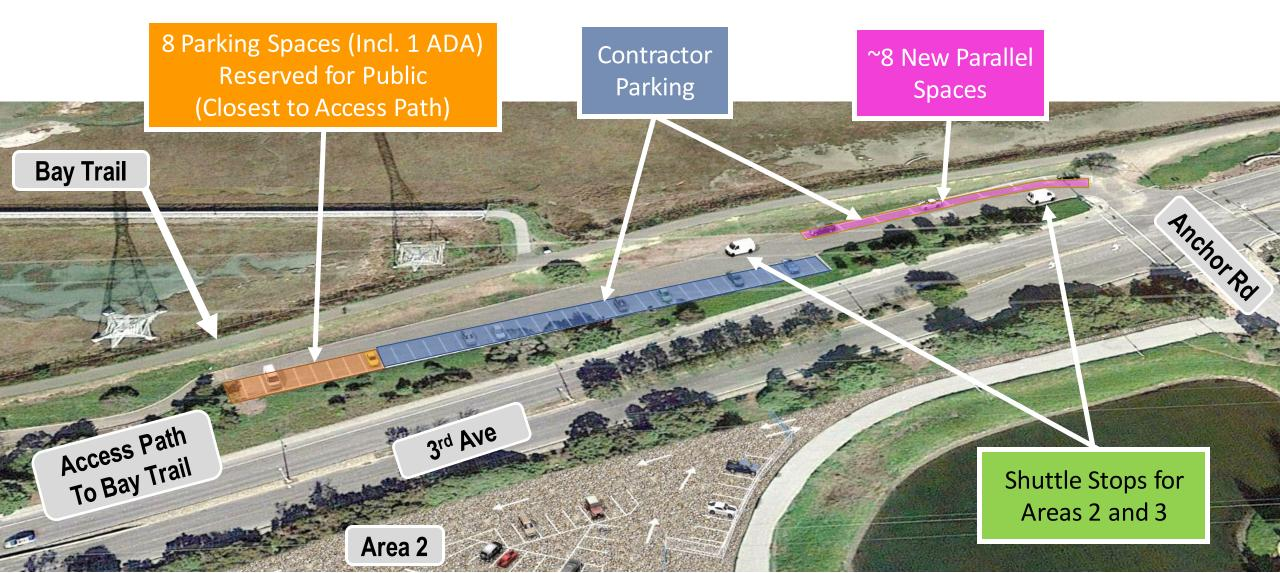
#### Preparation for Use:

- —Add/Stripe contractor designated parallel parking spaces
- —Designate public and contractor parking spaces; method of designation to be determined

### Access to/from Staging Area:

- —3rd Ave & Anchor Rd intersection
- -Entire lot available for weekend public parking (with exceptions on an as-needed basis)

# Area 3: Portion of Anchor Road Parking Lot Conceptual Rendering – Aerial View

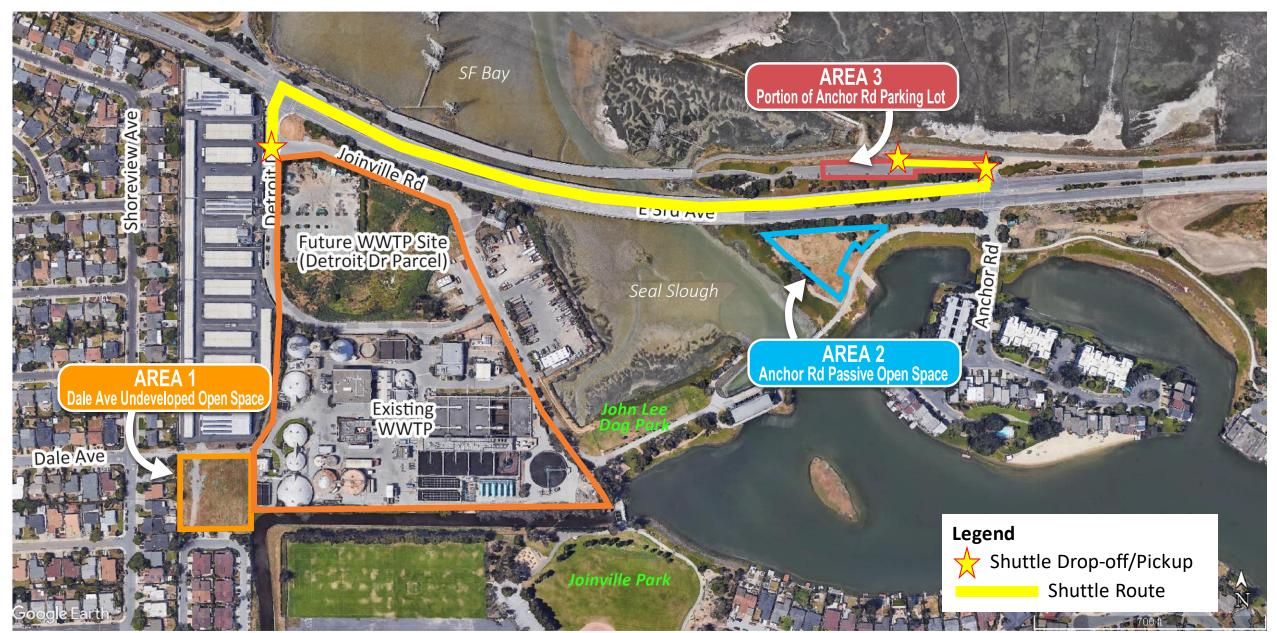


# Area 3: Portion of Anchor Road Parking Lot Post Construction Restoration Considerations

- Restoration Identified:
  - —Fix pavement of excessive wear or damage by patching, seal-coating, and/or striping
  - -Remove temporary parking designations
- Anticipated Temporary Use Schedule:
  - —September 2019 to August 2022



### **Contractor Shuttle Route / Stops**



# Pedestrian/Bicycle Routes Existing & Proposed Routes During Construction



# Parking Restrictions & Accommodations During Construction

Existing Parking to be Restricted/Limited

P

Parking & Facilities to be Promoted as Alternatives



Joinville Park Parking Lot

# Early Informational Signage

Early signs to be installed two months prior to access closures include:

- Detroit Drive indicating road closure and local business traffic only
- Dale Ave indicating path/access closure and alternate routes
- 3 At John Lee Dog Park indicating path access closure and alternate routes



### **Anticipated Temporary Use Schedules**

Staging Area	Start Use*	End Use*
1: Dale Ave Undeveloped Open Space (Including Dale Ave Ped/Bike Path Closure)	Oct 2018	Dec 2023
2: Anchor Rd Passive Open Space	Sep 2019	Aug 2022
3: Anchor Road Parking Lot	Sep 2019	Aug 2022

<sup>\*</sup> Dates are based on current schedule and are subject to change





### Recommendation

Approve the proposed temporary uses, durations, and restorations of three Parks & Recreation Department managed parcels, to support construction of the wastewater treatment plant upgrade and expansion project







PROTECTING THE BAY FOR A SUSTAINABLE FUTURE

**THANK YOU** 

